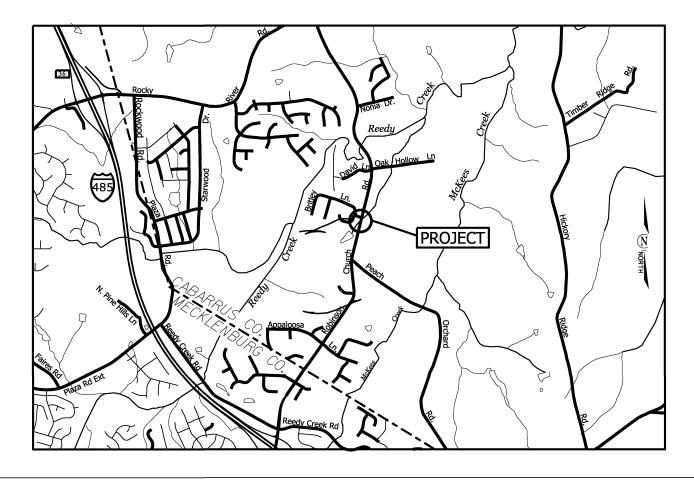
STATE OF NORTH CAROLINA DIVISION OF HIGHWAYS

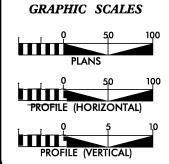
CABARRUS COUNTY

LOCATION: ROBINSON CHURCH RD. (SR 1168) 0.25 MILES NORTH OF PEACH ORCHARD RD. (SR 1169)

TYPE OF WORK: REMOVE AND REPLACE STRUCTURAL PIPE



ROJECT:



DESIGN DATA ot =

ADT = ADT = %
DHV = %
D = %
T = %
V = MPH

PROJECT LENGTH

LENGTH OF ROADWAY PROJECT 17110.1013801 = 0.01 MILES

TOTAL LENGTH OF STATE PROJECT = MILES

Prepared in the Office of: DIVISION OF HIGHWAYS

DIVISION TEN
DIVISION DESIGN / CONSTRUCT UNIT

2018 STANDARD SPECIFICATIONS

RIGHT OF WAY DATE:

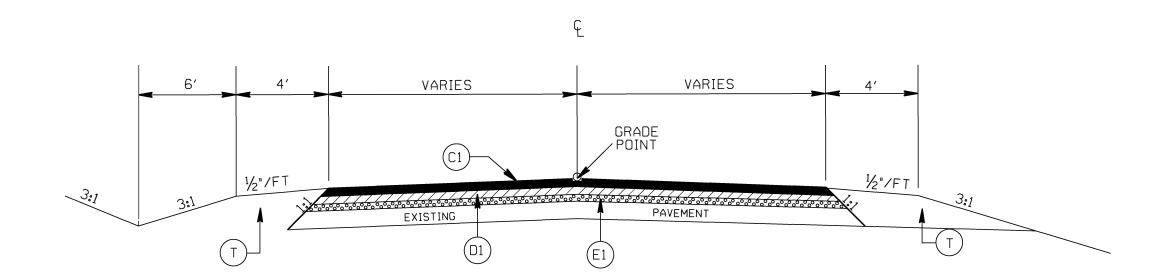
LETTING DATE:
DECEMBER 30, 2020



DIVISION OF HIGHWAYS STATE OF NORTH CAROLINA

PROVED BY DC ENGINEER

STATE	PROJECT NO.	SHEET NO.	TOTAL SHEETS		
N.C.	17110.1013801	2			
F.A. PRO	F.A. PROJECT NO.				



TYPICAL SECTION NO.1

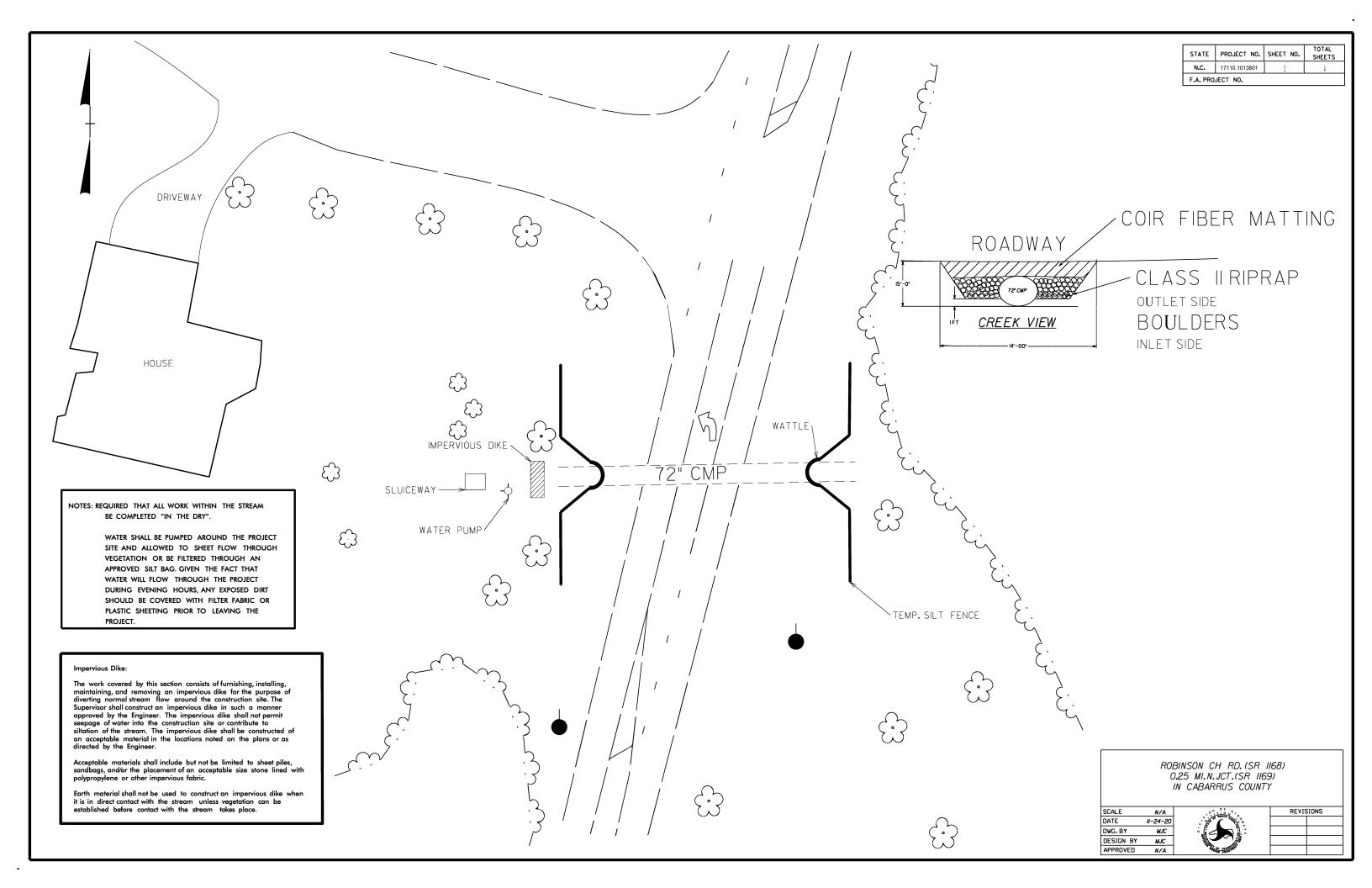
PAVEMENT SCHEDULE

(C1)	PROP. APPROX. 1.5" ASPHALT CONC. SURFACE COURSE, TYPE S9.5B, AT AN AVERAGE RATE OF 168 LBS. PER SQ. YD.
D1)	PROP. APPROX. 2.5" ASPHALT CONC. INTERMEDIATE COURSE, TYPE I19.0C, AT AN AVERAGE RATE OF 285 LBS. PER SQ. YD.
E1)	PROP. APPROX. 4" ASPHALT CONC. BASE COURSE, TYPE B25.0C, AT AN AVERAGE RATE OF 456 LBS. PER SQ. YD.
T	EARTH MATERIAL

REMOVE AND REPLACE STRUCTURAL PIPE

SCALE	r=50°
DATE	DEC 2017
DWG. BY	TBL
DESIGN BY	TWB
APPROVED	TWB

0 % 5 1 6 M	REVISIONS	
Sept of Contract of the Contra		
SO OF TRANSPOR		



DIVISION OF HIGHWAYS STATE OF NORTH CAROLINA

PROJECT REFERENCE NO.		SHEET NO.		
17110.1013801		4		
-				
ROADWAY DESIGN ENGINEER		HYDRAULICS ENGINEER		

SOIL STABILIZATION TIMEFRAMES

SITE DESCRIPTION	STABILIZATION TIME	TIMEFRAME EXCEPTIONS
PERIMETER DIKES, SWALES, DITCHES AND SLOPES	7 DAYS	NONE
HIGH QUALITY WATER (HQW) ZONES	7 DAYS	NONE
SLOPES STEEPER THAN 3:1	7 DAYS	IF SLOPES ARE 10'OR LESS IN LENGTH AND ARE NOT STEEPER THAN 2:1, 14 DAYS ARE ALLOWED.
SLOPES 3:1 OR FLATTER	14 DAYS	7 DAYS FOR SLOPES GREATER THAN 50'IN LENGTH.
ALL OTHER AREAS WITH SLOPES FLATTER THAN 4:1	I4 DAYS	NONE, EXCEPT FOR PERIMETERS AND HOW ZONES.